New York State Equitable Vaccine Administration Information

RPA #: PA-02-NY-4480 PW #: 151

October 14, 2021

Contents

Data Sources and Notes	3
Community Popup Vaccination Program	5
Strategies to Ensure Equitable Access at All Sites	12
Crossgates Mall, Former Lord & Taylor, Albany County	21
Queensbury Site, Warren County	23
State Fair, Onondaga County	25
Rochester Educational Opportunity Center (REOC), Monroe County	27
Jones Beach, Nassau County	29
SUNY Old Westbury, Nassau County	31
SUNY Stony Brook, Suffolk County	33
Suffolk Community College - Brentwood, Suffolk County	35
SUNY Stony Brook Southampton, Suffolk County	37
SUNY Orange, Orange County	39
Ulster County Fairground, Ulster County	41
Westchester County Center, Westchester County	43
SUNY Polytechnic, Oneida County	45
SUNY Oneonta, Otsego County	47
Yankee Stadium, Bronx County	49
Bay Eden Senior Center, Bronx County	51
Javits Center, New York County	53
Aqueduct Racetrack, Queens County	55
Plattsburgh International Airport, Clinton County	57
SUNY Potsdam, St. Lawrence County	59
SUNY Binghamton, Broome County	61
Corning Community College, Steuben County	63
University of Buffalo, Erie County	65
Conference Center of Niagara Falls, Niagara County	67
Medgar Evers College, Kings County	69
Yonkers National Guard Armory, Westchester County	71
York College, Queens County	73
SUNY Rockland (now Good Samaritan Hospital)	75

Data Sources and Notes

Social Vulnerability

New York State's laws and regulations reflect a commitment to protecting New Yorkers from discrimination on account of age, race, creed, color, national origin, sexual orientation, gender identity or expression, military status, sex, marital status, or disability. See NYS Executive Law § 291 et seq. Notably, New York State's laws include all protected classes identified in federal civil rights laws and include several additional protected classes, making the state a national leader in ensuring residents are protected from unlawful discrimination. New York State has administered its vaccination efforts in accordance with state and federal laws and has taken efforts to ensure that vaccine is available to all New Yorkers.

In accordance with FEMA guidance, New York State produced this SVI Report, which analyzes the demographics of those seeking vaccination, using the Social Vulnerability Index as a lens for determining where the greatest need exists. By reviewing the Social Vulnerability Index (SVI) values and, at the same time, evaluating available venues for accessibility, New York State was able to focus the use of FEMA funding on the highest-risk communities and underserved populations and prioritize limited resources to ensure an equitable pandemic response. Additionally, as noted on pages 56-60 of this report, New York State continues to take steps to ensure that vulnerable and minority populations receive outreach communications and have access to be vaccinated.

For example, the State:

- 1. Maintains a robust language access program, of over 200 languages, to ensure accessibility,
- 2. Uses targeted pop-up vaccination sites in vulnerable and minority communities to reach those incapable of making it to a larger vaccination site, and
- Partner with local organizations to reach as many New Yorkers as possible in places they trust – including over 200 community-based pop-up vaccination sites in churches, community centers, public housing complexes and cultural centers throughout the state (see list of entities in the answer to "Outreach and Engagement" below).

The Social Vulnerability Index is calculated by the CDC (https://www.atsdr.cdc.gov/placeandhealth/svi/index.html) at a census tract level across 4 dimensions (socioeconomic status, household composition & disability, minority status & language, housing type & transportation). These dimensions are then aggregated into an overall index that ranges from 0 to 1, with 0 being the least and 1 being the most socially vulnerable. SVI data is based on the latest available year 2018.

Each site's Social Vulnerability Score is calculated using (1) the zip code of residence of individuals vaccinated through each site and (2) the CDC's Social Vulnerability Index. Specifically, for each site, score is calculated by:

- Aggregating data on the total number of individuals vaccinated through each site (first or second dose) by zip code.
- Rolling up census tract SVI data to zip codes to calculate zip code level SVI.
 - Mapping between census tracts and zip codes is provided by HUD and is up to date as of Q4 2020.
 - Zip code level SVI is calculated as an average of the included census tracts weighted by the percent of that census tract's population that resides in the zip code (e.g., if a census tract represents 10% of a zip code's population its SVI would be weighted at 0.1 in the average calculation.)
- Calculating a weighted average Social Vulnerability Index for each site based on the volume of vaccinated individuals and each zip code's Social Vulnerability Index score.

All New York State vaccination data used in social vulnerability score calculation is as of 10/14/2021.

Other Data

The race of vaccinated individuals is collected both directly through providers and through the NY Vaccine Form (https://forms.ny.gov/s3/vaccine). (Demographic data is self-reported by individuals and excludes instances where individuals declined to answer, or information is not available.)

The racial breakdown of individuals vaccinated at each NYS mass vaccination site is compared to the racial breakdown of (1) all vaccinated individuals in that region and (2)the overall age 15+ population in that region. *Note: On 5/13/2021, New York State expanded eligibility to include minors aged 12 -15 years old. As data on vaccinations become available for this demographic population, The State's submission of the June SVI Report and following month reports include minors aged 12 -15 in region population totals to accurately report on the percentage of eligible population to receive vaccinations.*

Poverty rates and population totals by race for cities, towns, counties, regions, and other geographical area come from the US Census Bureau's 2019 estimates.

Demographic vaccination data is as of 10/14/2021 for all sites.

Other Important Notes

- 1. The State sites below were established in December 2020, prior to the provision of FEMA guidance and these reporting requirements.
- 2. The demographic data collected from vaccinated individuals is self-reported and subject to the limitations associated with all self-reported date.

Community Popup Vaccination Program

To ensure equitable distribution of the COVID-19 vaccine, in January Governor Cuomo launched New York State's community popup vaccination program. Through this program, the State has worked with a range of providers to set up "popup" vaccinations in the most socially vulnerable areas of the state, where access to healthcare is limited. These popups are established at entrenched locations in the community, including houses of worship, community centers, libraries, and housing developments.

This program complements the State's mass vaccination program, which is designed to reach as many people across the State as possible through strategically located, high-throughput vaccination clinics, to 1. Provide increased access to the vaccine in communities that may otherwise have limited access due to socioeconomic factors, and 2. Expand outreach to encourage vaccinations in communities that have higher rates of skepticism towards the vaccine.

The State community Popup Vaccination Program is also designed to reach as many people across the State as possible located in rural areas by strategically planning additional popup vaccination locations. In order to reach rural communities, the State established rotating mass vaccination sites in areas strategically located to serve transportation-limited populations in rural areas.

On a weekly basis, the State allocates doses specifically earmarked for popup vaccination efforts. These doses are distributed to one location (Wadsworth Laboratory) and re-distributed by the State direct to the popup location or to the provider. Similarly, the State provides each popup location with a "Community Vaccination Kit" that includes all necessary PPE, supplies, and IT infrastructure to set up a basic vaccination distribution clinic. State representatives from across relevant state agencies work directly with communities to ensure outreach for the popup is conducted, and transportation is coordinated where needed.

As of 10/14, we have fully vaccinated over 118,000 people at 355* popup vaccination sites across New York State, including:

- 106 houses of worship
- 133 community centers and libraries
- 45 public housing developments
- 23 medical clinics
- 119 other facilities

Among those Pop-ups, New York State has held special vaccination campaigns via the

following Pop-up types:

- 16 MTA and NFTA stations
- 5 Bodegas
- 7 Airports
- 15 New York State Parks
- 9 Early Voting Locations
- 30 Zip Codes with Low Vaccination Rates
- 9 State Office Building

Popup locations are chosen based on a range of factors surrounding vaccine equity and fairness, including but not limited to the Social Vulnerability Index (SVI). An analysis of popup vaccination clinics, by New York's 10 regional economic development areas, is below.

New York City:

Popup locations within New York City have been chosen based on SVI rankings and other socioeconomic indicators for specific boroughs, with the majority concentrated between the Bronx and Brooklyn, which both have SVI ratings above 0.8. and to date have the lowest vaccination rates in the State relative to their share of the statewide population.

193 popups in NYC so far (81,544 doses allocated and 80,592 fully vaccinated), including:

- 54in Bronx (17,742 doses allocated and 17,462 fully vaccinated), which has a county-wide SVI of .9927
- 54 in Brooklyn (17,187 doses allocated and 16,766 fully vaccinated), which has a county-wide SVI of .8153
- 39 in New York County (35,728 doses allocated and 35,515 fully vaccinated), which has a county-wide SVI of .551
- 32 in Queens (7,891 doses allocated and 7,922 fully vaccinated), which has a county-wide SVI of .6201
- 14 in Richmond (2,996 doses allocated and 2,927 fully vaccinated), which has a county-wide SVI of .4764

Hudson Valley:

44 popups in Hudson Valley (9,700 doses allocated and 9,181 fully vaccinated)

- 27 in Westchester (6,689 doses allocated and 6,427 fully vaccinated), which has a county-wide SVI over .5 and pockets of disparity which is where popups were focused (e.g. Yonkers andMt Vernon both have SVIs over .8)
- 9 in Rockland County (1,308 doses allocated and 1,192 fully vaccinated), which has a county-wide SVI of .6038
- 4 in Orange County (718 doses allocated and 665 fully vaccinated), which has a county-wide SVI of .5538
- 3 in Sullivan County (258 doses allocated and 230 fully vaccinated), which has a county-wide SVI of .7939
- 1 in Dutchess (476 doses allocated and 447 fully vaccinated)
- 2 in Ulster (251 doses allocated and 220 fully vaccinated), inareas with limited access to health care and SVIs over .5.

Finger Lakes:

31popups to date in Finger Lakes (4,391 doses allocated and 4,401 fully vaccinated)

- 27 in Monroe County (3,392 doses allocated and 3,402 fully vaccinated), most in the City of Rochester which has SVI over .8
- 2 in Ontario County (544 doses allocated and 548 fully vaccinated), 1 in Livingston County (139 dosesallocated and 135 fully vaccinated), and 1 in Wayne County (299 doses and 299 fully vaccinated) to serve populations with limited access to health care; 1 in Wyoming County

Central NY:

14 popups so far in Central NY (2,832 doses allocated and 2,822 fully vaccinated)

- 11 in Onondaga County (2,568 doses allocated and 2,558 fully vaccinated), most in Syracuse which has SVI over .8
- 1 in Madison County (222 doses allocated and 222 fully vaccinated) in city of Oneida which has SVI over .6, 1 in Oswego County, and 4in Cayuga County

Long Island:

51 popups so far on Long Island (10,176 doses allocated and 10,108 fully vaccinated)

- 23 in Nassau County (5,121 doses allocated and 5,126 fully vaccinated)
 - Across several areas with SVIs over .5, including Uniondale, Freeport, Hempstead, and Westbury.
- 28 in Suffolk County (5,055 doses allocated and 4,982 fully vaccinated)
 - Across several areas with SVIs over .5 that have socioeconomic disparities, including Brentwood, Hampton Bays, and Patchogue.

Western NY:

29 popups so far in Western NY (5,825 doses allocated and 5,642 fully vaccinated)

- 24 in Erie County (4,258 doses and 4,144 fully vaccinated), 16 of which were in City of Buffalo which has SVI over .8
- 5 in Niagara County (735 doses allocated and 706 fully vaccinated), all in City of Niagara Falls which has SVI over .8
- 4 in Chautauqua County (616 doses allocated and 600 fully vaccinated) County SVI of .7248
- 2 in Allegany County (216 doses allocated and 192 fully vaccinated) County SVI of .5818

Capital District:

22 popups so far in Capital District (2,253 doses allocated and 2,099 fully vaccinated), including:

- 10 in Albany County (1,168 doses allocated and fully vaccinated), all in the City of Albany which has SVIover .8
- 5 in Schenectady County (400 doses allocated and 1,025 fully vaccinated),
 all in City of Schenectadywhich has SVI over .8
- 2 in Rensselaer County (175 doses allocated and 170 fully vaccinated), in Troy which has SVI over .8
- 2 in Washington County (8 doses allocated and 8 fully vaccinated)
- 1 in each of Columbia County (102 doses allocated and 102 fully vaccinated), Greene County (118 dosesallocated and 115 fully vaccinated), and Saratoga County (223doses allocated and 217 fully vaccinated), to serve populations in rural areas, with limited access to health care.

Mohawk Valley:

9 popups so far in Mohawk Valley (1,347 doses allocated and 1,335 fully vaccinated)

- 6 in Oneida County (1,225 doses allocated and 1,213 fully vaccinated), split between Utica and Rome whichboth have SVIs over .8
- 1 in Montgomery County (108 doses allocated and 108 fully vaccinated), which has a county-wide SVI of .8306., 1 in Schoharie County, and 1 in Otsego County (14 doses allocated and 14 fully vaccinated)

Southern Tier:

17 popups so far in Southern Tier (1,826 doses allocated and 1,910 fully vaccinated), including:

- 3 in Chemung County (455 doses allocated and 563 fully vaccinated), all in Elmira which has SVI over .8
- 9 in Broome County (941 doses allocated and 918 fully vaccinated), most in Binghamton and Endicott which both have SVIs over .8
- 3 in Steuben County (173 doses allocated and 172 fully vaccinated) and 2 in Tompkins County (257 doses allocated and 257 fully vaccinated) to serve populations with limited access to health care.

North Country:

4 popups so far in North Country (41 doses allocated and 39 fully vaccinated), including:

 3 in Jefferson County (25 doses allocated and 23 fully vaccinated) and 1 in St. Lawrence County (0 doses allocated and 0 fully vaccinated)

MTA and NFTA Stations

11 MTA popups so far, including:

- 1 in Bronx, which has a county-wide SVI of .9927
- 2 in Brooklyn, which has a county-wide SVI of .8153
- 3 in New York County, which has a county-wide SVI of .551
- 2 in Nassau County, across several areas with SVIs over .5, including Uniondale,
 Freeport, Hempstead, and Westbury
- 2 in Queens, which has a county-wide SVI of .6201
- 1 in Westchester, which has a county-wide SVI over .5 and pockets of disparity

which is where popups were focused (e.g. Yonkers and Mt Vernon both have SVIs over .8)

5 NFTA popups so far, including:

- 4 in Erie County, which has SVI over .8
- 1 in Niagara County, which has SVI over .8

Bodegas

5 Bodega popups so far, including:

- 1 in Bronx County
- 2 in Kings County
- 1 in Queens County
- 2 in Richmond County
- 1 in New York County

Airports

7 Airport popups so far, including:

- 2 in Queens County
- 1 in Westchester County
- 1 in Albany County
- 1 in Onondaga County
- 1 in Monroe County
- 1 in Buffalo County

New York State Parks

15 New York State popups so far, including:

- 4 in Suffolk County
- 1 in Nassau County

- 1 in Erie County
- 1 in New York County
- 1 in Westchester County
- 1 in Rensselaer County
- 1 in Onondaga County
- 1 in Rockland County
- 1 in Wyoming County
- 1 in Bronx County
- 1 in Tompkins County
- 1 in Jefferson County

Early Voting

- 9 Early Voting popups, including:
 - 1 in Nassau County, 1 in Queens County, 1 in Bronx County, 1 in Kings County, 1 in Richmond County, 1 in New York County, 1 in Schenectady County, 1 in Monroe County, and 1 in Erie County

Zip Code

- 30 Zip Code popups, including:
 - Capital Region: 2 in Albany County and 2 in Washington County
 - Central New York: 1 in Oswego County, 1 in Cayuga County, and 1 in Onondaga County
 - Finger Lakes: 2 in Monroe County
 - Hudson Valley: 1 in Rockland County
 - Long Island: 3 in Nassau County and 1 in Suffolk County
 - Mohawk Valley: 1 in Schoharie County
 - North Country: 1 in Jefferson County and 1 in St. Lawrence County

- New York City: 2 in Queens County, 2 in Bronx County, 3 in Kings County
- Southern Tier: 2 in Steuben County and 1 in Broome County
- Western New York: 1 in Allegany County, 1 in Niagara County, and 1 in Erie County

State Office Buildings

9 State Office Buildings, including:

- 1 in Sullivan County
- 1 in New York County
- 1 in Nassau County
- 1 in Suffolk County
- 1 in Dutchess County
- 1 in Albany County
- 1 in Jefferson County
- 1 in Oneida County
- 1 in Onondaga County
- 1 in Broome County

Strategies to Ensure Equitable Access at All Sites

Outreach and Engagement Approach

Outreach and engagement for all sites is a continuous process, especially for our community popup efforts, which depend on outreach to be successful. Community leaders are regularly engaged to spread the word about vaccine efforts, and to help reduce hesitancy by building vaccine confidence. Popup efforts take place primarily at key community locations, suchas churches, community centers, and libraries, and outreach is conducted by both the State and the community to encourage residents to get vaccinated. Participation rates across our popup efforts have been high, with all allocated doses used.

^{*}Vaccine doses were reallocated once Pop-ups completed, so Doses Allocated equals Doses Administered because any remaining vaccine was reallocated

In addition to the statewide Vaccinate New York campaign that is being run on TV/ digital / radio / social media and OTT, digital ads specifically targeted to the FEMA identified zip codes are running to build awareness of eligibility and to provide a clear call to action with a clickable link to scheduling.

As demand for mass vaccination sites decline, New York State is shifting from a mass vaccination focus towards working with medical providers to get as many people vaccinated. The New York State Department of Health (DOH) conducts direct follow up and outreach with primacy care providers, family medicine, pediatricians, hospitals, and other medical practitioners to reiterate the call to action to get more people vaccinated. Additionally, guidance has been provided to allow for additional providers to register to receive doses in efforts to vaccinate NYS residents as they went to the doctor's office for their annual physical.

Outreach and engagement at mass vaccination sites continues to be an important part of operations. Vaccination sites are typically developed in coordination with the local county health departments and other local, community leaders, to ensure access for all residents in the area. As New York State vaccination strategy adjusts in response to declining demand for mass vaccination site appointments, the State is working to ensure individuals in each community have access to and know where to receive vaccine appointments. All mass vaccination site leads are directed to identify a listing of local medical providers and pharmacies offering J&J, Pfizer, and Moderna vaccines in order to best support walk-ins and communicate vaccine information to members of the community.

The State has also developed partnerships with numerous providers to tailor outreach and engagement to a variety of communities across the state. See Appendix for a complete list of private partners.

Targeted Outreach for Equity, Access, and Promotion

The NYS Vaccine Equity Task Force also lead a Fireside chat series with trusted messengers - clinicians, public health experts, faith leaders and community leaders. A fireside toolkit was also developed in the top 6 languages and can be found at www.ny.gov/vetf, along with the 10 archived fireside chats.

The State engages with 300+ community-based sites—including at all 33 New York City Housing Authority (NYCHA) sites, which house over 7,600 seniors—at public housing complexes, community, religious, and cultural centers statewide which have volunteered to house these sites through the NYS Vaccine Equity Task Force. These sites have enabled nearly 70,000+ New Yorkers to receive their first COVID-19 vaccine dose.

On May 4th, NYSDOH and SOFA issued guidance directing to each county and local health department to develop an in-home vaccination plan that employs

mechanisms to identify those that need an in-home vaccine, clearly identifies a single point of contact at the local level to assist homebound individuals in getting vaccinated, and employs aggressive multi-systems outreach and education to direct those in need to the point of contact. Each county has identified their single point of contact and is publicly available.

New York State provides transportation accommodations for individuals with disabilities through the NYS Homebound Vaccination Program, which has been recognized and cited as a national model. Individuals that need an in-home vaccination have the ability to contact their identified county point of contact to schedule a vaccination in-home.

New York City provides transportation accommodations for individuals needing a vaccine that are 65 or older through "Access-a-Ride," which is a division under the Metropolitan Transportation Authority (MTA).

The State also recognizes the importance of developing tailored outreach and engagement to target population segments, and thus has established several targeted vaccination programs in partnership with local entities to reach populations with limited access to vaccine information and vaccinations. For example, through the O-Agency Link-Outreach-Vaccinate (O-LOV) COVID-19 Vaccination Program, the State had supported weekly provider-hosted education seminars for individuals experiencing homeless.

In April, the State coordinated with local health departments and local providers established a campaign to bring pop-up vaccination sites to farm and food production facilities to provide access directly to farm production workers and farm workers in rural areas, including migrant workers. The effort recognizes that the needs of food production and farm workers across the state by bringing vaccination events directly to their places of employment.

In April, New York State's, "Roll Up Your Sleeve" Campaign began engaging with houses of worship of all faiths across the state to sign up as vaccination sites for their communities, significantly increasing the number of doses local communities can administer. As part of this campaign, medical providers volunteer to partner with houses of worship to conduct vaccination clinics, furthering the state's commitment to ensure fairness and equity in the vaccine distribution process. This campaign builds on the state's efforts to bring the vaccine to underserved communities and combat vaccine hesitancy through houses of worship. Since March 8, over 200 new houses of worship have signed up to serve their communities. Interested medical providers and houses of worship can sign up at The Roll Up Your Sleeve website (https://covid19vaccine.health.ny.gov/roll-your-sleeve).

In May, the State established vaccination events at key MTA and NFTA transit stations in New York City, Long Island, and Western New York to accommodate New Yorkers' schedules and reach individuals on their daily commute, vaccinating over 12,500 people in total. Each site was established to support high volume geographic

locations to reach as many individuals as possible, especially those in proximity to target SVI regions. In order to ensure access for all individuals interested in receiving a vaccine, all sites were open for walk-in vaccinations and offer the J&J vaccine. The State also provides transportation-related incentives to any individual who receives a vaccine at these sites to encourage participation in the program.

In May, the state established pop-up vaccination events at seven airports around the state, including John F. Kennedy International Airport and LaGuardia Airport. By expanding vaccine access to people passing through major transportation hubs and those who are traveling, New York State is furthering efforts to prevent the continued spread of the virus.

In May, the State developed dashboard with real time zip code level data for local health departments to use as a tool to target vaccine, outreach, and education efforts in under vaccinated communities. All local health departments, including NYC, have access to the dashboard.

In June, the State coordinated with the New York State Gaming Commission to announce a "Vax and Scratch" incentive program. The program provides free NYS lottery scratch-off tickets to individuals 18 and older who take their first dose or single dose vaccine at one of 10 selected state ran sites. After seeing significant interest in the weekly incentive program, the state has extended the program for an additional week at 10 newly selected state ran sites.

In June, the State announced an incentive program for residents between the ages of 12 and 17. Those who receive their first dose of vaccine will be entered into a raffle to win a full-ride scholarship to a New York public university.

In June, New York State established pop-ups at 15 New York State Parks, and initiated a vaccine incentive program that provided free State Park passes to New Yorkers vaccinated in a select window of time.

In June, New York State analyzed vaccination rates across the state and identified zip codes with the lowest 25% of vaccination rates. With this information, New York State launched a campaign to establish pop-ups at key sites within these zip codes. This effort is aimed at making the vaccine convenient and accessible in areas most in need.

In June, New York State established pop-ups near early voting locations in zip codes that were lower than the statewide average. New York State partnered with local governments and medical partners to provide these pop-ups and make the vaccine convenient and accessible for New Yorkers going to vote.

In June, New York State launched an outbound campaign to identify medical providers interested in supporting additional vaccination events and matched them to houses of worship with congregation members who have yet to be vaccinated via other channels.

In June, New York State converted the Mass Vaccination Sites that it operated in Oneonta and Potsdam into trailers provided by FEMA. The trailers are designed rotate through various locations around the state to provide vaccine access directly to unvaccinated communities. The mobility of the trailers provides New York State with the ability to reach vulnerable populations in areas of highest need.

In July, New York State launched a vaccine pop-up event at the Albany Empire State Plaza on July 4th during the fireworks display in celebration of Independence Day.

In July, the State announced allocating \$15 Million to strengthen communication, expand public education and enhance ongoing outreach efforts in communities disproportionally affected. New York awarded \$5.5 Million to the Hispanic Federation and the Federation of Protestant Welfare Agencies, and \$1 Million was awarded to New York Immigration Coalition, Asian American Federation, Charles B. Wang Community Center, and APICHA Community Health Center.

In August, New York State established nine new State employee-only vaccination sites in locations with high concentrations of State employees to make getting vaccinated as convenient as possible for those who haven't been yet. These sites were established in sync with Governor Andrew Cuomo's July 28 announcement that State employees and patient-facing employees in state-run hospitals will be required to get vaccinated by Labor Day.

Registration Process

For mass vaccination sites, registration can occur online, via telephone, or in -person at the mass vaccination site. The online registration process is simple and can be done on either a computer/laptop or mobile phone. For individuals who can't easily access the internet, they can call our call center to make an appointment, which is operational from 7am to 11pm every day. And for individuals who do not have access to either of those options, they can go straight to the site and dedicated staff members at the mass vaccination site will register the individual as a walk-in appointment.

For individuals with limited English proficiency, Call Center prompts are available in the six languages required by the statewide language access policy (NYS Executive Order 26). Call Center operators are also supported real-time by Language Line third-party language translators to support other languages as needed. For individuals with speech or hearing disabilities, the state's TTY hotline (7-1-1 or 1-800-421-1220) is available to support appointment scheduling.

For community popups, providers use their own scheduling system to schedule appointments, and often allow walk-ins. Appointments are typically scheduled in conjunction with community leaders, and are only for people from specific communities, which, as shown above, are primarily chosen based on socioeconomic indicators like SVI.

Physical Site Design and Accessibility

All mass vaccinations sites are ADA accessible and have wheelchairs available onsite. Sites in New York City and other urban areas are situated near public transportation options, and in some cases, transportation has been provided to sites to increase access for specific communities. All sites have parking options as well. Some sites, like Yankee stadium, are restricted to residents of specific geographic areas to increase access to counties and zip codes with lower vaccination rates (e.g. the Bronx, the NYC boroughs).

All sites have direct access to New York's Language Access Line, which provides telephonic translation services for individuals who do not speak English in more than 240 languages (https://www.languageline.com/client-services/list-of-languages). All sites also have devices equipped with a Language Services Video Application to support video translation services for individuals who do not speak English and interpretation services for individuals who require American Sign Language (ASL) support. The NYS Department of Health Vaccine Website (https://covid19vaccine.health.ny.gov/), "Am I Eligible?" site (https://am-i-eligible.covid19vaccine.health.ny.gov/), and vaccine form (https://forms.ny.gov/s3/vaccine) are all available in the following languages:

- Spanish
- Chinese
- Russian
- Haitian Creole
- Bengali
- Korean

The State's vaccine scheduling system is also able to be translated into the languages listed above.

For individuals who possess smartphones, the NYS vaccine form is available on-site to download via QR code in the languages above to accommodate individuals with limited English proficiency.

Community popups are also wheelchair accessible and have translation services available as needed.

Evaluation and Continuous Improvement Plan

Each week New York State continuously evaluates mass vaccination efforts and community popup initiatives to ensure equitable vaccine distribution. For mass vaccination sites, we try to allocate more vaccines each week to areas that have the lowest relative vaccination rates. Similarly, we try each week to allocate more vaccine to our popup's effort. The biggest challenge is balancing throughput with equity. We are continuously assessing and working to improve.

New York State is constantly analyzing and monitoring vaccination progress across the state to ensure equitable distribution of the vaccine. Leveraging a combination of national, public data sources from the CDC and the Census Bureau, combined with internal data on vaccination progress, a regular pull of zip code-level progress of vaccinations across the State focuses on equity across race, ethnicity, social vulnerability, disability and age. In partnership with our Counties and their local health departments, we communicate focus areas each week, to ensure that underserved zip codes and specific populations are brought up to parity. Data is shared with county health departments to aid their planning, and clear targets around expected progress are shared with counties serving the most vulnerable, to ensure goals are aligned and progress can be measured. These metrics are being tracked across sites including our mass vaccination sites, local health department pods and all other providers such as hospitals, pharmacies, medical practices.

The New York State Vaccine Equity Task Force and the COVID-19 Vaccination Hotline support the State's Compliant Policy by serving as public resources for individuals to contact and begin a complaint process. In addition, the New York State Vaccine Equity Task Force provides recommendations to the Governor's Office and DOH on how to facilitate equity in vaccine distribution and administration.

To support equitable access to vaccination sites, New York State provides the option for individuals to indicate language access and accessibility needs through the State's vaccine scheduling system (CDMS). By collecting optional demographic information for individuals with limited English proficiency and/or disabilities and providing practical applications for this data collection, the State can reduce barriers which may have otherwise prevent these demographic populations from receiving a vaccine. Currently, the State's vaccine scheduling system includes the following questions and response options to identify individuals with limited English proficiency and/or disabilities:

Category	Current Question and Response Options in CDMS		Practical Application of Data Collection
Language Access	#1 Please choose your preferred language.	□ English □ Español (Spanish) □ বাংলা (Bengali) □ 中文 (Chinese) □ Kreyòl Ayisyen (Haitian Creole) □ 한국어 (Korean) □ Русский (Russian) □ Vitaliano (Italian) □ Dolski (Polish)	Allows individuals to access the vaccine scheduling system in preferred language.
	#2 I will need non- English Language assistance.	☐ Select Option	Allows vaccination site staff to identify appointments where individuals will require non-English language assistance in order to best provide services.
Accessibility/ Disability	#3 I am a person with a disability and require an accessible area.	☐ Select Option to prompt additional question	Allows vaccination site staff to identify and prepare for the specific accessibility needs an individual will require during their appointment.
	#4 What are your accessibility needs?	☐ Write in Option for individuals to indicate specific accessibility needs	Allows vaccination site staff to prepare accommodations for the individuals specific needs, as necessary.

New York State also collects demographic information related to comorbidities and/or disabilities through the State's vaccine form (https://forms.ny.gov/s3/vaccine); This allows the State to identify the number of individuals intending to be vaccinated who self-identify has having a comorbidity or a disability (For a list of comorbidities, visit: https://www.ny.gov/sites/ny.gov/files/atoms/files/ComordbititiesCOVID19.pdf).

Category	Current Question and Response Options in Vaccine Form		Practical Application of Data Collection
Disability	#1 Do you have a comorbidity or underlying condition as defined by the New York Department of Health? *	□ Yes □ No	Allows New York State to track information related to the number of individuals that self-identify as having a comorbidity or disability

Additionally, New York State continues to make progress in enhancing the reporting of Sexual Orientation and Gender Identify (SO/GI) demographics. A comprehensive review of SO/GI demographic reporting across the State's vaccine program was conducted to evaluate current data collection practices.

In June, the following SO/GI related demographic questions were incorporated within the State's mandatory state vaccine form to fulfill FEMA requirements.

Category	SO/GI Working Group Proposed Question and Response Options	
Legal Sex	#1 What is your gender identity? *	□ Male □ Female □ Transgender Male □ Transgender Female □ Non-Binary □ + Gender Non-Conforming □ Gender not listed (write-in) □ Choose not to respond
Sexual Orientation	#2 What is your sexual orientation?	Straight or heterosexual Gay Lesbian Bisexual Queer Pansexual Asexual Not sure/ Questioning Sexual Orientation not listed (write-in) Choose not to respond

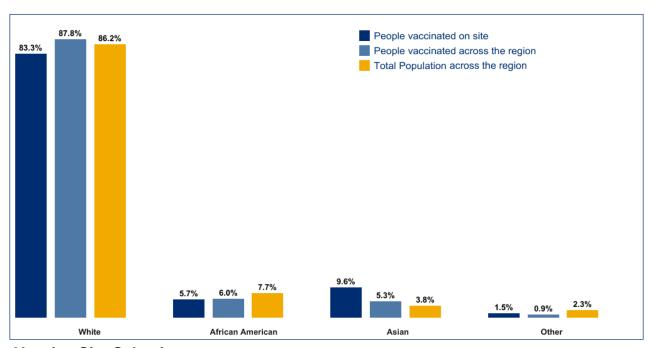
The above questions and response options were successfully implemented into the state's vaccine form (https://forms.ny.gov/s3/vaccine) as required fields. Moving forward, the State will continue its analysis to identify any gaps in SO/GI demographic reporting and work to better identify, track, and measure equitable vaccination for SO/GI demographic populations. The State will continue coordination with FEMA Region 2 to determine questions and response options to be incorporated into New York State data collection as required.

Crossgates Mall, Former Lord & Taylor, Albany County

Social Vulnerability Score

Weighted average score of **0.31** based on the CDC's Social Vulnerability Index.

Crossgates Mall – Vaccinations by Race



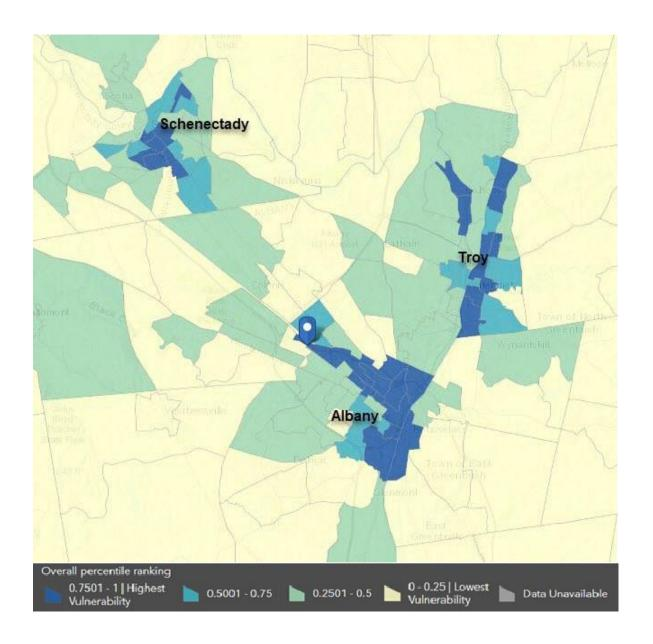
Vaccine Site Selection

Location (address or coordinates)	1 Crossgates Mall Rd., Albany NY 12203
Vaccine site type	Type 3
Site Status (active, planned, or closed)	Active
Site Capacity (vaccinations per day)	2,600
Actual site throughput (doses provided over the past 30 days)	124 per day (avg.)

Albany County serves as the main hub for New York's "Capital District," which contains three of the state's most socially vulnerable and diverse cities - Albany, Schenectady, and Troy. The total population of the three cities combined is over 210,000 people, higher than most of the counties in New York State.

 Albany, the most populous city of the three, is 33.7% Black or African American, significantly higher than the statewide average of 17.3%. Schenectady and Troy are both higher as well, at 24.5%, and 23.4% respectively.

- The poverty rates in all three cities are well above the statewide average of 13%, with Troy at 20.0%, Albany at 15.4%, and Schenectady at 13.5%. Of the individuals living below poverty, 32% in Troy have children under 18; in Albany and Schenectady it is about a quarter (26% and 25% respectively).
- Although the counties they are in may have Social Vulnerability Index Ratings below 0.5, each of these three cities has a comparatively high SVI Rating, as evidenced by the CDC SVI map below. These cities are concentrated areas with significant disparities that deserve increased access to the vaccine. SUNY Albany site was added to adequately support these communities.

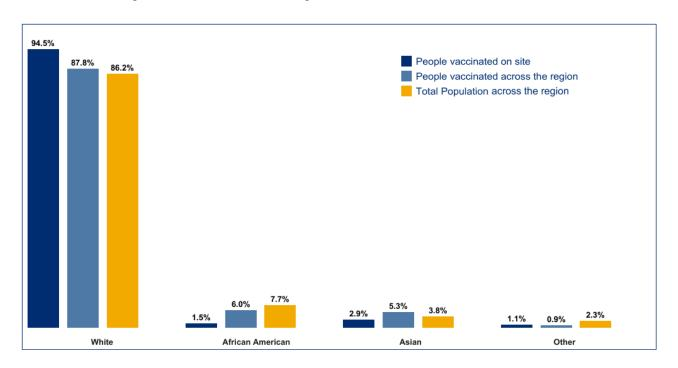


Queensbury Site, Warren County

Social Vulnerability Score

Weighted average score of **0.33** based on the CDC's Social Vulnerability Index.

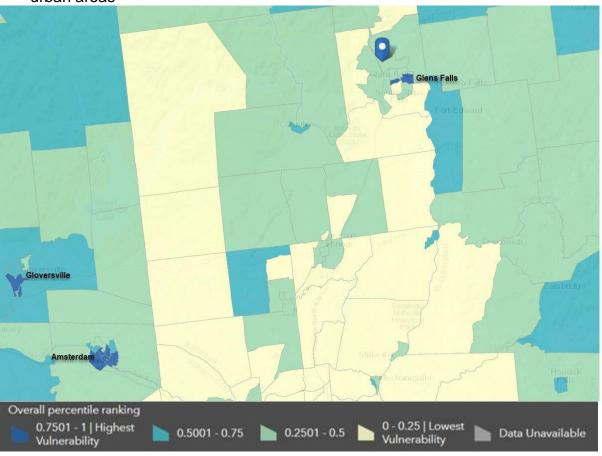
Queensbury-Vaccinations by Race



	Queensbury Aviation Mall – Sears, 578 Aviation Road, Queensbury, NY 12804
Vaccine site type	Type 3
Site Status (active, planned, or closed)	Closed – Last Day of Operations: 7/26
Site Capacity (vaccinations per day)	6,000
Actual site throughput (doses provided over the past 30 days)	N/A

- Queensbury Site was added to boost vaccine availability in the Capital Region and areas north of Albany:
 - Prior to Queensbury site addition, the next site north of SUNY Albany was in Plattsburgh, 160+ miles away (2.5-hour drive from Albany).
 - The Queensbury Site is located near a critical transport route, the I-87 highway connecting upstate and downstate New York, facilitating access to vaccination across Capital Region and areas north of Albany.

- Several socially vulnerable urban areas are within ~50 miles of the Queensbury Site, including:
 - Amsterdam 17,700 population
 - o Glen Falls − 14,700 population
 - Gloversville 14,700 population
- The poverty rates in all three cities are well above the statewide average of 13%, with Amsterdam at 27.5%, Gloversville at 26.5%, and Glen Falls at 15.8%.
- In addition, there are many rural census tracts with SVIs >0.5 (e.g., Census Tract 740, 880, 606 amongst others). In these areas, health infrastructure may be limited, highlighting the importance of facilitating vaccination to help control future COVID outbreaks.
- Queensbury Site was added to adequately support these relatively poor, rural, and urban areas

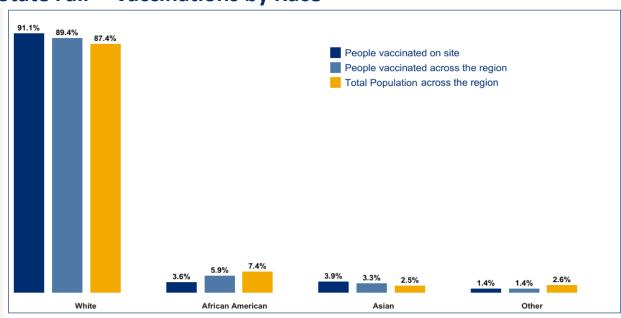


State Fair, Onondaga County

Social Vulnerability Score

Weighted average score of **0.35** based on the CDC's Social Vulnerability Index.

State Fair – Vaccinations by Race



	NYS Fairgrounds, 581 State Fair Blvd Syracuse, NY 13209
Vaccine site type	Type 2
Site Status (active, planned, or closed)	Active
Site Capacity (vaccinations per day)	7,500
Actual site throughput (doses provided over the past 30 days)	62 per day (avg.)

- Onondaga County, the most populous and diverse county in the Central New York region, has a SVI of 0.52, with 14.6% of the population living in poverty and 22.9% of the population identifying as a minority.
- In particular, the State Fair site is in Syracuse, one of the state's most socially
 vulnerable and diverse cities with population of 142,327 and a poverty rate of 31%,
 well above the statewide poverty rate of 13%. 30% of Syracuse residents identify as
 Black or African American, which is significantly higher than the statewide
 average of 17%.
- The State Fair site is also well positioned to serve residents from Oswego (SVI of 0.65) and Cayuga (SVI of 0.5) counties.

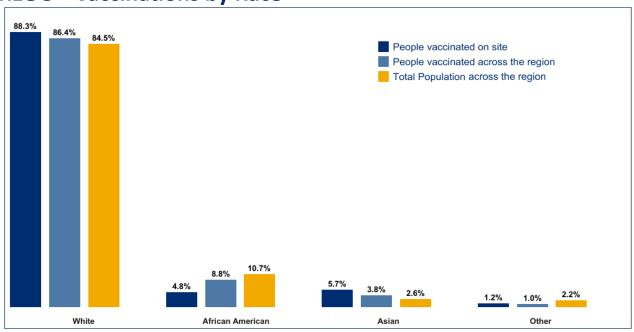


Rochester Educational Opportunity Center (REOC), Monroe County

Social Vulnerability Score

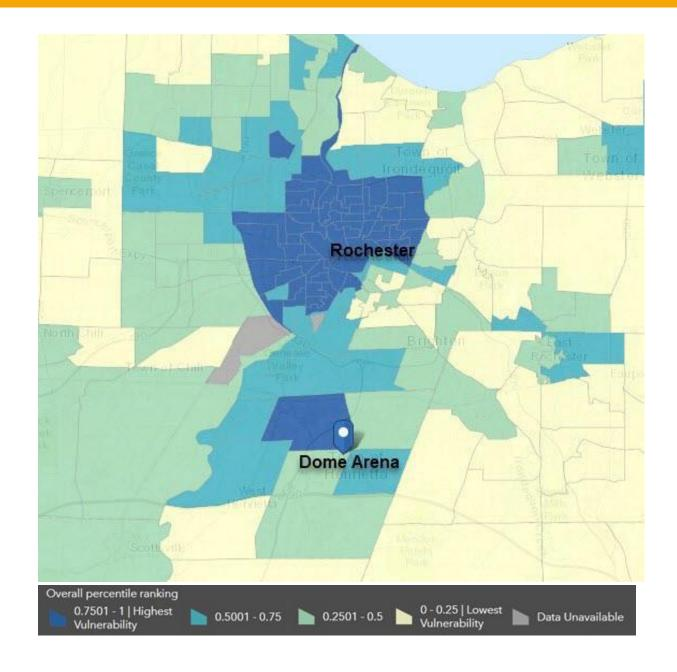
Weighted average score of **0.32** based on the CDC's Social Vulnerability Index.

REOC – Vaccinations by Race



Location (address or coordinates)	2695 East Henrietta Road, Rochester, NY 14467
Vaccine site type	Type 2
Site Status (active, planned, or closed)	Active
Site Capacity (vaccinations per day)	3,000
Actual site throughput (doses provided over the past 30 days)	33 per day (avg.)

- Monroe County, the most populous and diverse county in the Finger Lakes region, has a SVI of 0.52, with 14.7% of the population living in poverty and 29.2% of the population identifying as a minority.
- In particular, the Rochester Dome site is in one of the state's most socially vulnerable and diverse cities with population of 205,695 (higher population than all other Finger Lakes counties) and a poverty rate of 31.3%, well above the statewide poverty rate of 13%. 39.8% of Rochester residents identify as Black or African American, which is significantly higher than the statewide average of 17%.

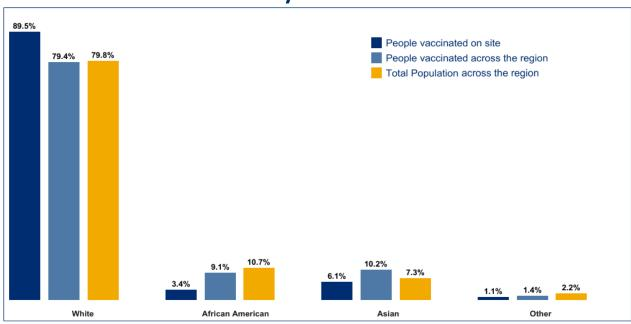


Jones Beach, Nassau County

Social Vulnerability Score

Weighted average score of **0.22** based on the CDC's Social Vulnerability Index.

Jones Beach – Vaccinations by Race



Location (address or coordinates)	1 Ocean Pkwy, Wantagh, NY 11793
Vaccine site type	Type 3
Site Status (active, planned, or closed)	Closed – Last Day of Operations: 7/19
Site Capacity (vaccinations per day)	2,000
Actual site throughput (doses provided over	N/A
the past 30 days)	

- Due to Long Island's density, high population (15% of NY total population), and close links to NYC, rapid COVID transmission can occur. Outside of NYC, they are the counties that have been hit the hardest by COVID-19 in terms of cases, positivity rates, hospitalizations, and deaths. Mass vaccination sites are critical to control spread of COVID.
- In particular, the Jones Beach site is close to several pockets of high social vulnerability:
 - Hempstead 55,000 population
 - Freeport 43,000 population

- Westbury 15,351 population
- Hempstead has a poverty rate of 18.9%, well above the statewide average of 13%.
- These 3 areas are also particularly diverse. Hempstead, the most populous city of the three, is 45% Black or African American, significantly higher than the statewide average of 17%. Freeport and Westbury are both higher as well, at 30%, and 23% respectively.

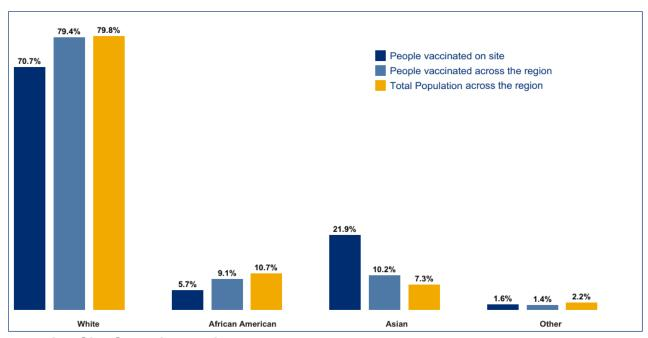


SUNY Old Westbury, Nassau County

Social Vulnerability Score

Weighted average score of **0.24** based on the CDC's Social Vulnerability Index.

SUNY Old Westbury – Vaccinations by Race



	Clark Center, Gate C, Store Hill Road and Cherry Road, Old Westbury, NY 11568
Vaccine site type	Type 3
Site Status (active, planned, or closed)	Active
Site Capacity (vaccinations per day)	2,000
Actual site throughput (doses provided over the past 30 days)	144 per day (avg.)

- Due to Long Island's density, high population (15% of NY total population), and close links to NYC, rapid COVID transmission can occur. Outside of NYC, they are the counties that have been hit the hardest by COVID-19 in terms of cases, positivity rates, hospitalizations, and deaths. Mass vaccination sites are critical to control spread of COVID.
- In particular, the SUNY Old Westbury site is close to several pockets of high social vulnerability:
 - Hempstead 55,000 population
 - Westbury 15,351 population

- Hempstead has a poverty rate of 18.9%, well above the statewide average of 13%.
- These 3 areas are also particularly diverse. Hempstead, the most populous city of the three, is 45% Black or African American, significantly higher than the statewide average of 17%. Westbury is also higher as well, at 23% Black or African American.

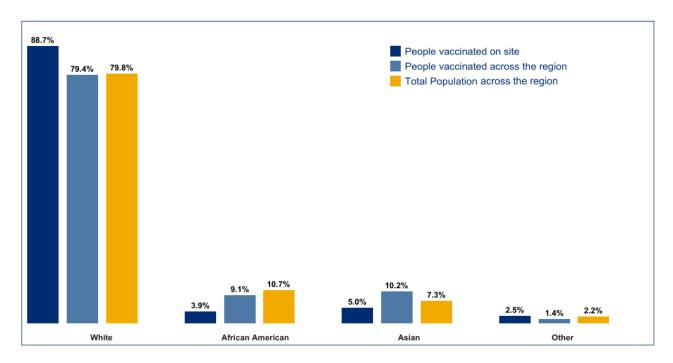


SUNY Stony Brook, Suffolk County

Social Vulnerability Score

Weighted average score of **0.23** based on the CDC's Social Vulnerability Index.

SUNY Stony Brook – Vaccinations by Race

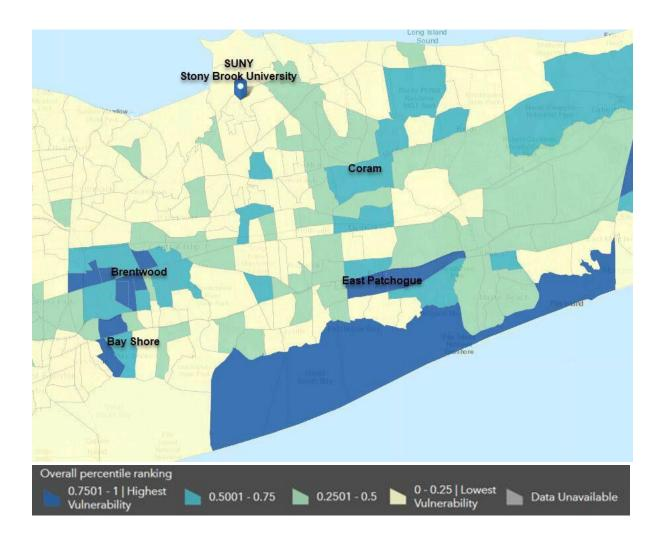


Vaccine Site Selection Rationale

Location (address or coordinates)	100 Nichols Rd, Stony Brook, NY 11794
Vaccine site type	Type 2
Site Status (active, planned, or closed)	Active
Site Capacity (vaccinations per day)	3,000
Actual site throughput (doses provided over	241 per day (avg.)
the past 30 days)	

 Due to Long Island's density, high population (15% of NY total population), and close links to NYC, rapid COVID transmission can occur. Outside of NYC, they are the counties that have been hit the hardest by COVID-19 in terms of cases, positivity rates, hospitalizations, and deaths. Mass vaccination sites are critical to control spread of COVID.

- In particular, the SUNY Stony Brook site is close to several pockets of high social vulnerability:
 - o Coram 39,000 population
 - o Brentwood 61,000 population
 - o Bayshore 26,000 population

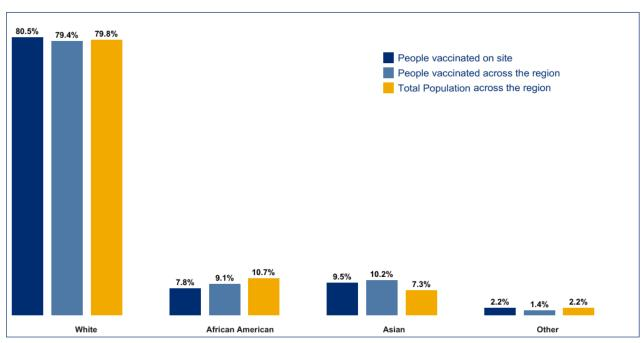


Suffolk Community College - Brentwood, Suffolk County

Social Vulnerability Score

Weighted average score of **0.34** based on the CDC's Social Vulnerability Index.

Suffolk Community College – Vaccinations by Race



	Suffolk Federal Credit Union Arena, 1001 Crooked Hill Road, Brentwood, NY 11717
Vaccine site type	Type 3
Site Status (active, planned, or closed)	Closed – Last Day of Operations: 7/9
Site Capacity (vaccinations per day)	2,000
Actual site throughput (doses provided over	N/A
the past 30 days)	

- Due to Long Island's density, high population (15% of NY total population), and close links to NYC, rapid COVID transmission can occur. Outside of NYC, they are the counties that have been hit the hardest by COVID-19 in terms of cases, positivity rates, hospitalizations, and deaths. Mass vaccination sites are critical to control spread of COVID.
- In particular, the Suffolk Community College site is close to several pockets of high social vulnerability:
 - o Coram 39,000 population

- Brentwood 61,000 population
- Bayshore 26,000 population
- East Patchogue 22,000 population

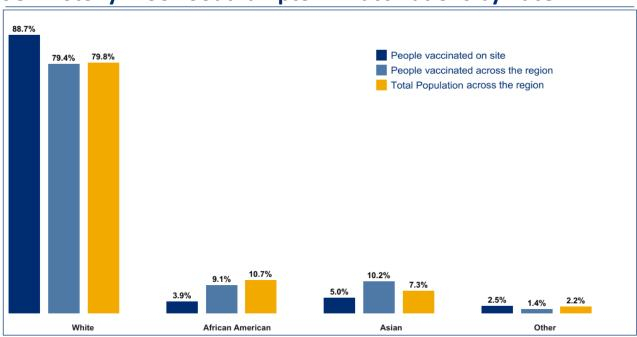


SUNY Stony Brook Southampton, Suffolk County

Social Vulnerability Score

Weighted average score of **0.32** based on the CDC's Social Vulnerability Index.

SUNY Stony Brook Southampton – Vaccinations by Race

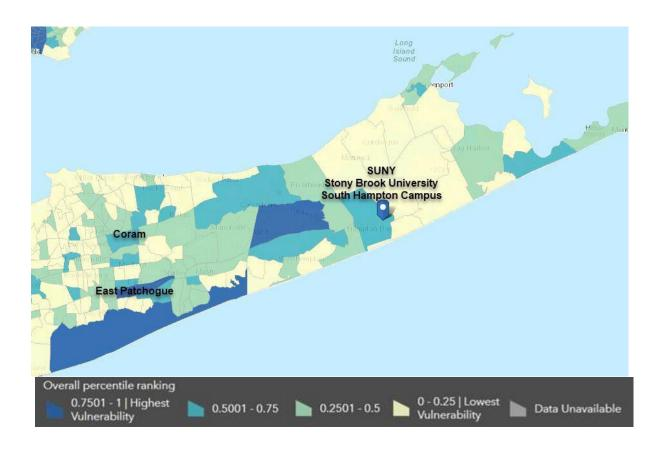


Vaccine Site Selection Rationale

,	SUNY Stony Brook Southampton Campus, 70 Tuckahoe Road, Southampton, NY 11968
Vaccine site type	Type 3
Site Status (active, planned, or closed)	Closed – Last Day of Operations: 7/26
Site Capacity (vaccinations per day)	1,000
Actual site throughput (doses provided over the past 30 days)	N/A

 Due to Long Island's density, high population (15% of NY total population), and close links to NYC, rapid COVID transmission can occur. Outside of NYC, they are the counties that have been hit the hardest by COVID-19 in terms of cases, positivity rates, hospitalizations, and deaths. Mass vaccination sites are critical to control spread of COVID.

- In particular, the SUNY Stony Brook Southampton site is close to several pockets of high social vulnerability:
 - Coram 39,000 population
 - East Patchogue 22,000 population

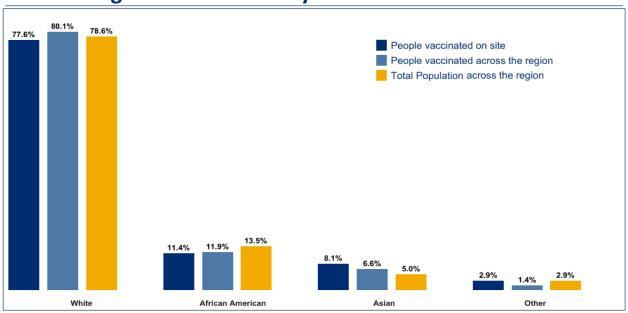


SUNY Orange, Orange County

Social Vulnerability Score

Weighted average score of **0.43** based on the CDC's Social Vulnerability Index.

SUNY Orange – Vaccinations by Race



	Diana Physical Education Center, 9 East Conkling Ave. Middletown, NY 10940
Vaccine site type	Type 3
Site Status (active, planned, or closed)	Closed – Last Day of Operations: 7/26
Site Capacity (vaccinations per day)	4,000
Actual site throughput (doses provided over the past 30 days)	N/A

- Orange County, a county of ~378k population in the Mid-Hudson region, has an above-average SVI score of 0.55, with 11.8% of the population living in poverty and 35.1% of the population identifying as a minority.
- In particular, the SUNY Orange Site is in Middletown, a diverse and socially vulnerable city with a poverty rate of 15%, above the statewide poverty rate of 13%. Also, 22% of Middletown residents identify as Black or African American, which is higher than the statewide average of 17%.
- The SUNY Orange site is also well positioned to serve residents across Mid-Hudson, including several areas of high social vulnerability including:

- o Fallsburg 13k population, with 19.2% poverty rate
- o Kingston − 23k population, with 19.2% poverty rate
- Poughkeepsie 31k population with 19.4% poverty rate
- Newburgh 28k population, with 25.4% poverty rate

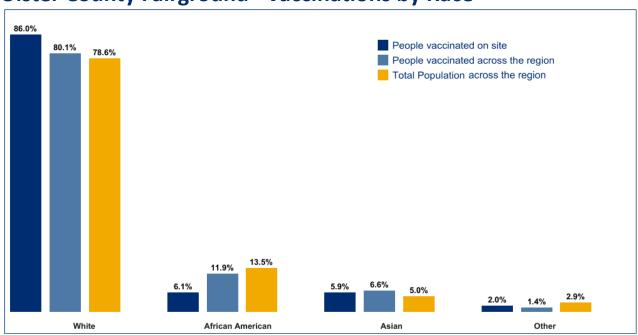


<u>Ulster County Fairground, Ulster County</u>

Social Vulnerability Score

Weighted average score of **0.41** based on the CDC's Social Vulnerability Index.

Ulster County Fairground – Vaccinations by Race



,	249 Libertyville Road, New Paltz, NY 12561
Vaccine site type	Type 3
Site Status (active, planned, or closed)	Closed – Last Day of Operations: 6/29
Site Capacity (vaccinations per day)	2,500
Actual site throughput (doses provided over	N/A
the past 30 days)	

- Like the SUNY Orange site, the Ulster County Fairground is well positioned to serve residents in need across Mid-Hudson, including several areas of high social vulnerability including:
 - Fallsburg 13k population, with 19.2% poverty rate
 - Kingston 23k population, with 19.2% poverty rate

- o Poughkeepsie 31k population with 19.4% poverty rate
- Newburgh 28k population, with 25.4% poverty rate
- In particular, the Ulster County Fairground is close to a critical transportation hub, the I-87 highway, which links upstate and downstate NY. This facilitates access for a wide range of New Yorkers across the state.

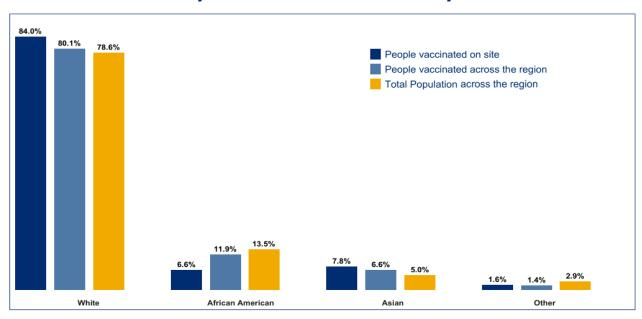


Westchester County Center, Westchester County

Social Vulnerability Score

Weighted average score of **0.33** based on the CDC's Social Vulnerability Index.

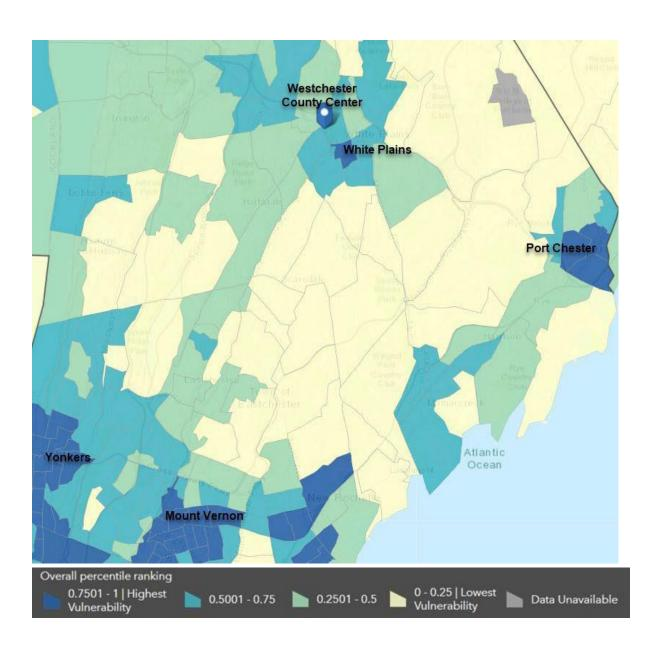
Westchester County Center – Vaccinations by Race



Location (address or coordinates)	198 Central Avenue, White Plains, NY 10606
Vaccine site type	Type 2
Site Status (active, planned, or closed)	Active
Site Capacity (vaccinations per day)	3,000
Actual site throughput (doses provided over the past 30 days)	219 per day (avg.)

- Westchester County, one of the most populous counties in New York
 with ~969k residents, is a critical juncture linking NYC to the rest of the State. It is
 also a key transportation hub in the tri-state region, bordering NJ. and CT. This
 highlights the importance of establishing a vaccination site in the county to control
 the spread of COVID.
- Westchester is also particularly diverse, with 46% of all residents identifying as a minority.
- In particular, the Westchester County Center site is in White Plains, a city with above average vulnerability.

- The Westchester County Center in White Plains is also located near several other areas of high social vulnerability including:
 - o Yonkers 200k population, with 14.9% poverty rate
 - o Mount Vernon − 67k population, with 13.9% poverty rate
 - Sleepy Hollow 10k population, with 13.4% poverty rate
 - o Port Chester 29k population, with 11.0% poverty rate

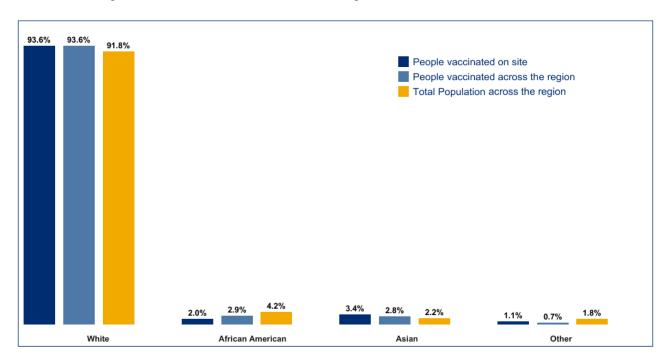


SUNY Polytechnic, Oneida County

Social Vulnerability Score

Weighted average score of **0.39** based on the CDC's Social Vulnerability Index.

SUNY Polytechnic-Vaccinations by Race



,	Wildcat Field House, 880 Wildcat Drive, Utica, NY, 13502
Vaccine site type	Type 3
Site Status (active, planned, or closed)	Closed – Last Day of Operations: 7/19
Site Capacity (vaccinations per day)	3,000
Actual site throughput (doses provided over the past 30 days)	N/A

- Oneida County, the most populous counties in Mohawk Valley with ~231k residents, has a SVI of 0.69 and poverty rate of 16.1%, well above the state average of 13%. It also neighbors several other counties with above average SVI, including:
 - Montgomery County SVI of 0.83, poverty rate of 19.9%
 - Herkimer County SVI of 0.53, poverty rate of 14.6%
 - Fulton County SVI of 0.50, poverty rate of 15.5%
- In particular, the SUNY Poly site is located in Utica, one of the largest cities in

Mohawk Valley with a population of 60k, and one of the poorest cities in Mohawk Valley with a poverty rate of 29.4%.

- In addition to large rural areas of above average SVI near Utica, there are also several highly vulnerable pockets including:
 - o Rome 32k population, with 19.5% poverty rate
 - Herkimer 10k population, with 14.3% poverty rate
 - o St. Johnsville 2k population, with 29% poverty rate

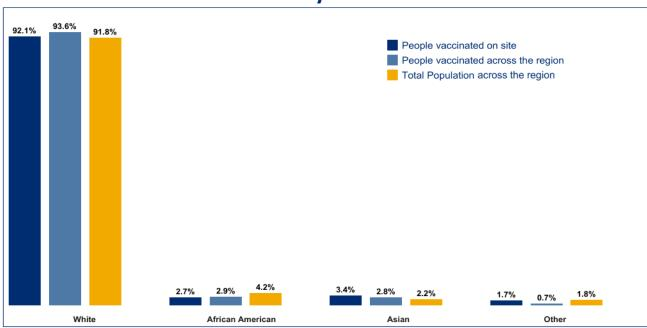


SUNY Oneonta, Otsego County

Social Vulnerability Score

Weighted average score of **0.45** based on the CDC's Social Vulnerability Index.

SUNY Oneonta – Vaccinations by Race

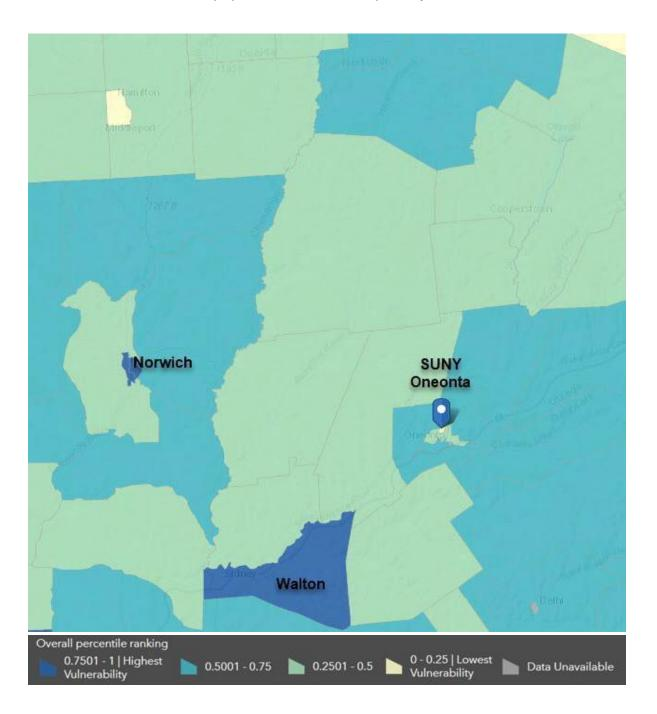


Vaccine Site Selection Rationale

	Alumni Fieldhouse, 108 Ravine Parkway, Oneonta, NY 13820
Vaccine site type	Type 3
Site Status (active, planned, or closed)	Closed – Last Day of Operations: 6/21
Site Capacity (vaccinations per day)	4,000
Actual site throughput (doses provided over	N/A
the past 30 days)	

• SUNY Oneonta is in the heart of the northern Appalachians, a rural mountainous area of above average social vulnerability and poverty. Oneonta, a city of ~14k people, has a poverty rate of 22.2%, well above the state average of 13%.

- In addition to many large census tracts of above average SVI near Oneonta (e.g., Tracts 5905 and 5907), there are also several highly vulnerable pockets of social vulnerability including:
 - Norwich 7k population, with 22.9% poverty rate
 - Walton − 5k population, with 23.6% poverty rate

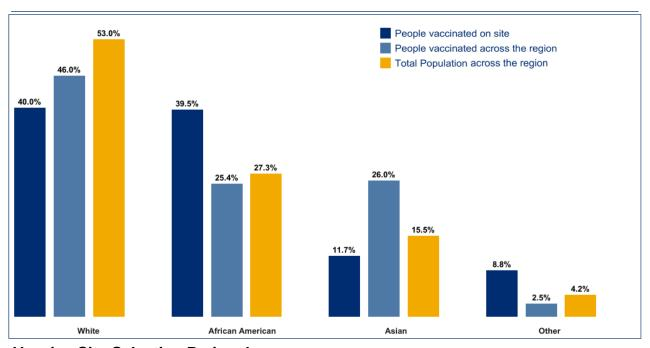


Yankee Stadium, Bronx County

Social Vulnerability Score

Weighted average score of **0.87** based on the CDC's Social Vulnerability Index.

Yankee Stadium - Vaccinations by Race



Location (address or coordinates)	1 E 161 St, The Bronx, NY 10451
Vaccine site type	Type 3
Site Status (active, planned, or closed)	Active
Site Capacity (vaccinations per day)	1,500
Actual site throughput (doses provided over	
the past 30 days)	*Daily site operating hours vary

- Bronx County is the county with the highest social vulnerability across the state of New York (SVI of 0.99). Over 90% of Bronx residents identify as a minority (well above the state average of 17%), and over 29% are living in poverty (well above the state average of 13%).
- To ensure vaccinations were going to this community of high need, Yankee Stadium was designed as a Bronx-resident only mass vaccination site. As of 5/12, 56,055 Bronx residents have been vaccinated at Yankee Stadium.

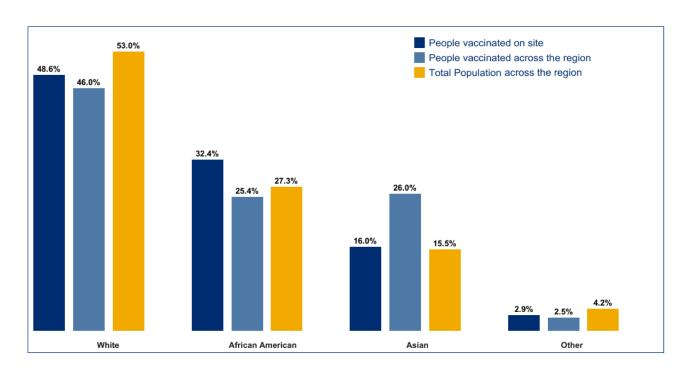


Bay Eden Senior Center, Bronx County

Social Vulnerability Score

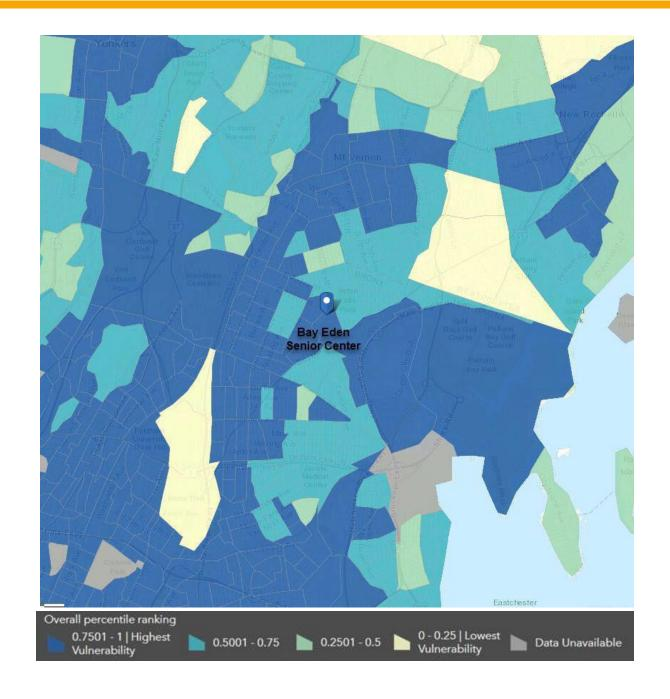
Weighted average score of **0.62** based on the CDC's Social Vulnerability Index.

Bronx Bay Eden Senior Center-Vaccinations by Race



,	Bay Eden Senior Center, 1220 East 229th St. Bronx, NY 10466
Vaccine site type	Type 3
Site Status (active, planned, or closed)	Active
Site Capacity (vaccinations per day)	2,000
Actual site throughput (doses provided over the past 30 days)	109 per day (avg.)

- Bronx County is the county with the highest social vulnerability across the state of New York (SVI of 0.99). Over 90% of Bronx residents identify as a minority (well above the state average of 17%), and over 29% are living in poverty (well above the state average of 13%).
- The Bay Eden Center is directly in an area of high social vulnerability and is in walking distance of stations on two subway lines linking the area directly to areas of deep social vulnerability directly south of the facility.

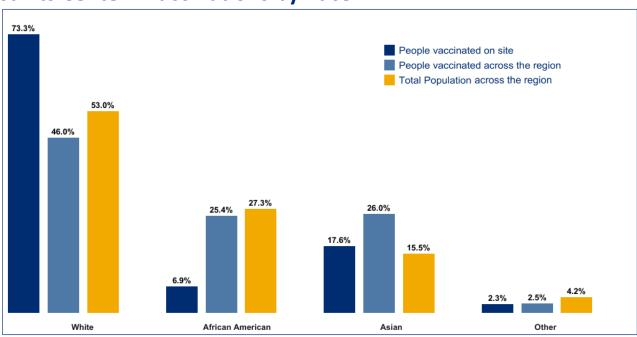


Javits Center, New York County

Social Vulnerability Score

Weighted average score of **0.40** based on the CDC's Social Vulnerability Index.

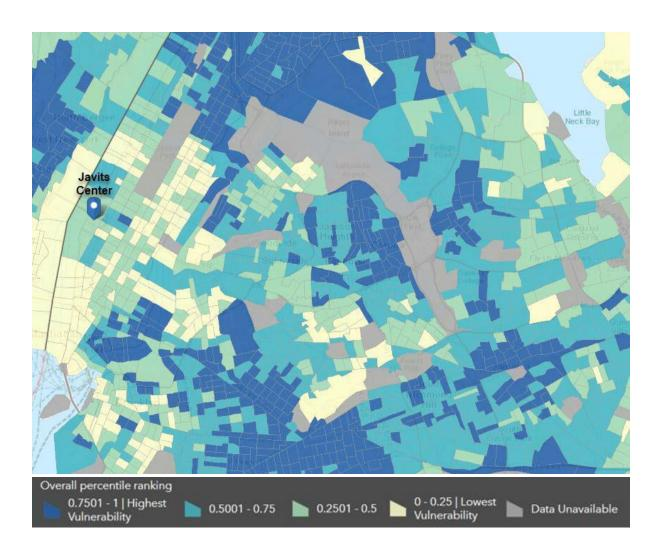
Javits Center-Vaccinations by Race



Location (address or coordinates)	429 11th Avenue, New York, NY 10018
Vaccine site type	Type 1
Site Status (active, planned, or closed)	Closed – Last Day of Operations: 7/9
Site Capacity (vaccinations per day)	15,000
Actual site throughput (doses provided over	N/A
the past 30 days)	

- New York City is the largest city in the U.S., with over 8.4M residents. It is also one
 of the most diverse cities in New York, with only 43% of residents identifying as
 White compared to 70% White statewide. Despite pockets of high wealth and
 privilege, there remain large areas of poverty across the city, which has an overall
 poverty rate of 17.9%, higher than the statewide average of 13%.
- Javits Center was one of the first sites established because of:
 - The importance of reaching people in need of vaccination in NYC, given NYC's high population density and position as a central hub of transit (Javits

- is just a 15-min walk away from Penn Station, a critical transportation artery for the entire East Coast).
- Large size Javits can vaccinate 10,000 people per day
- Familiarity with site Javits was the site of a FEMA / New York temporary hospital site, so staff were already familiar with the site layout and could quickly stand up a vaccination site once the EUA was approved.

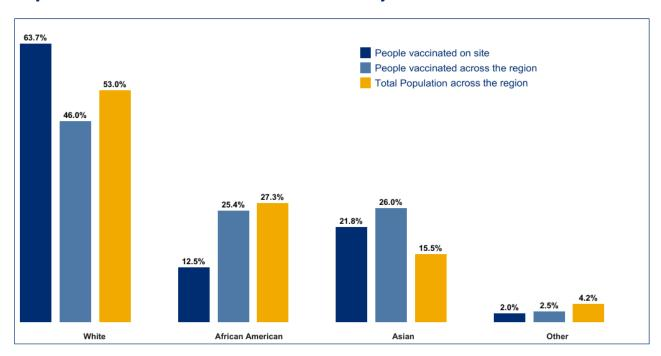


Aqueduct Racetrack, Queens County

Social Vulnerability Score

Weighted average score of **0.43** based on the CDC's Social Vulnerability Index.

Aqueduct Racetrack – Vaccinations by Race



	Racing Hall, 110-00 Rockaway Blvd, South
	Ozone Park, NY 11420
Vaccine site type	Type 2
Site Status (active, planned, or closed)	Active
Site Capacity (vaccinations per day)	4,000
Actual site throughput (doses provided over	210 per day (avg.)
the past 30 days)	

- New York City is the largest city in the U.S., with over 8.4M residents. It is also one
 of the most diverse cities in New York, with only 43% of residents identifying as
 White compared to 70% White statewide. Despite pockets of high wealth and
 privilege, there remain large areas of poverty across the city, which has an overall
 poverty rate of 17.9%, higher than the statewide average of 13%.
- In particular, Aqueduct Racetrack is in Queens, a populous, diverse county with high social vulnerability (SVI of 0.62). ~75% of Queens residents identify as a minority

and 13% of people live in poverty. Queens was also one of the counties that was hardest hit by COVID, with the 2^{nd} highest total number of deaths from COVID (5,343 deaths as of 4/1/2021). This highlights the importance of bringing vaccination site directly to this community.

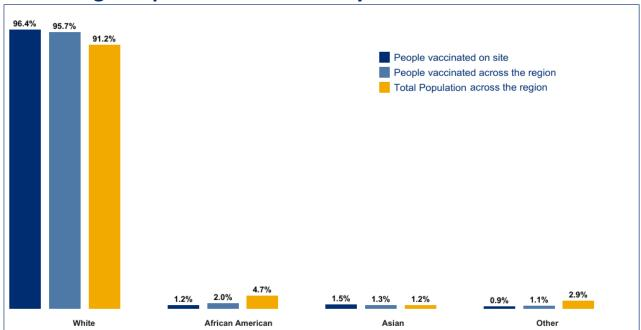


Plattsburgh International Airport, Clinton County

Social Vulnerability Score

Weighted average score of **0.42** based on the CDC's Social Vulnerability Index.

Plattsburgh Airport – Vaccinations by Race



	Connecticut Building, 213 Connecticut Rd, Plattsburgh, NY 12903
Vaccine site type	Type 3
Site Status (active, planned, or closed)	Closed – Last Day of Operations: 7/19
Site Capacity (vaccinations per day)	2,000
Actual site throughput (doses provided over the past 30 days)	N/A

- Clinton County is a high social vulnerability county (SVI of 0.53), where 15.3% of the population lives in poverty, above the state average of 13%.
- The Plattsburgh Airport site is located near a critical transportation artery, the I-87, which links upstate and downstate NY, facilitating access to vaccination for many New Yorkers.
- It is also near Franklin County, which has an SVI of 0.71 and above-average povertylevels (18.2% of residents live in poverty).

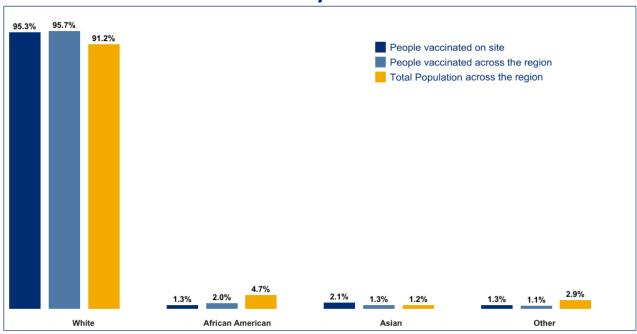


SUNY Potsdam, St. Lawrence County

Social Vulnerability Score

Weighted average score of **0.53** based on the CDC's Social Vulnerability Index.

SUNY Potsdam – Vaccinations by Race



Location (address or coordinates)	44 Pierrepont Ave, Potsdam, NY 13676
Vaccine site type	Type 3
Site Status (active, planned, or closed)	Closed – Last Day of Operations: 6/21
Site Capacity (vaccinations per day)	2,000
Actual site throughput (doses provided over	N/A
the past 30 days)	

- St. Lawrence County, one of the largest counties in North Country with population of 109k, has high social vulnerability (SVI of 0.75) and poverty (17.7% of the population lives in poverty, above the state average of 13%).
- In particular, the SUNY Potsdam site is located near several areas of extremely high social vulnerability including:
 - Potsdam 15k population, of which 19.3% lives in poverty

- Massena 12k population, of which 21.1% lives in poverty
- o Ogdensburg 10k population, of which 22.7% lives in poverty

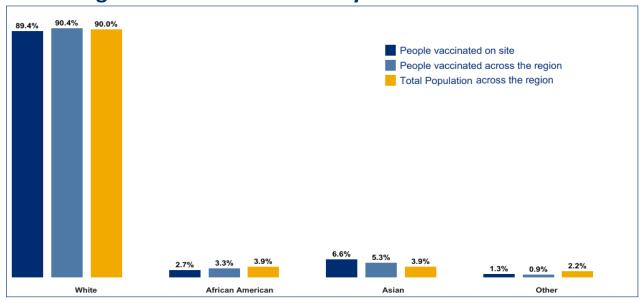


SUNY Binghamton, Broome County

Social Vulnerability Score

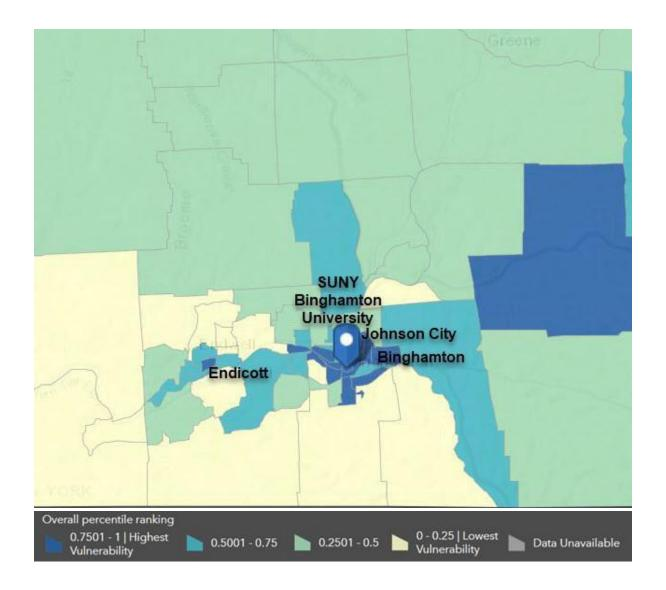
Weighted average score of **0.43** based on the CDC's Social Vulnerability Index.

SUNY Binghamton – Vaccinations by Race



Location (address or coordinates)	10 Gannett Drive, Johnson City, NY 13790
Vaccine site type	Type 3
Site Status (active, planned, or closed)	Closed – Last Day of Operations: 7/26
Site Capacity (vaccinations per day)	2,000
Actual site throughput (doses provided over	N/A
the past 30 days)	

- Broome County, the most populous county in the Southern Tier Region of NY with population of ~194,000, has high social vulnerability (SVI of 0.62) and poverty (17.0% of residents live in poverty, above the state average of 13%).
- SUNY Binghamton is well positioned to serve residents of the Greater Binghamton Area, a socially vulnerable, dense urban area that includes:
 - Binghamton 44k population, of which 32.6% lives in poverty
 - Endicott 13k population, of which 19.7% lives in poverty
 - Johnson City 14k population, of which 20.3% lives in poverty

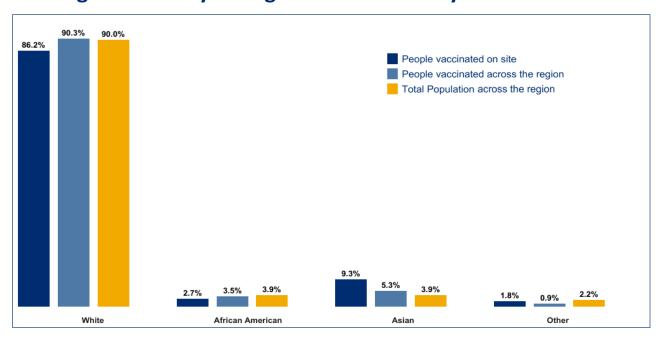


Corning Community College, Steuben County

Social Vulnerability Score

Weighted average score of **0.38** based on the CDC's Social Vulnerability Index.

Corning Community College-Vaccinations by Race



	Gymnasium and Wellness Education Center, 1 Academic Drive, Corning, NY 14830
Vaccine site type	Type 3
Site Status (active, planned, or closed)	Closed – Last Day of Operations: 6/21
Site Capacity (vaccinations per day)	1,000
Actual site throughput (doses provided over	N/A
the past 30 days)	

- In the predominantly rural Southern Tier, Corning is located at the juncture of 2 critical transportation routes: the I-86 that connects East and West NY, and the I-99 that connects NY with Pennsylvania to the south. Corning is also the headquarters of the Fortune 500 materials maker Corning. As a result, even though the population of Corning is relatively small at ~11,000 people, thousands more people may travel to Corning for work. This highlights the importance of establishing a vaccination site in Corning to provide:
 - Easy access to residents and essential workers across key regions in the state (and PA).

- Corning Community College is particularly well positioned to serve residents of highly socially vulnerable areas including:
 - Corning 10k population, of which 16.5% live in poverty
 - o Bath 12k population, of which 17.1% lives in poverty
 - Elmira 27k population, of which 26.2% lives in poverty

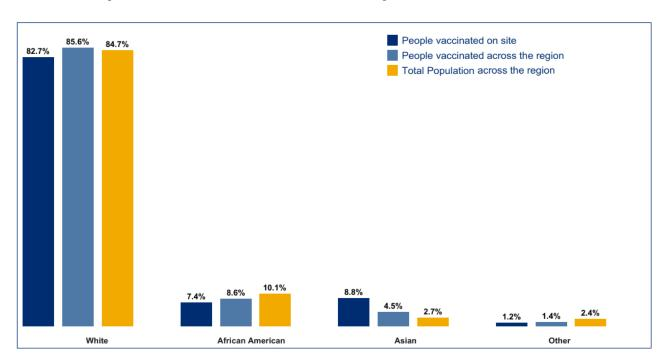


University of Buffalo, Erie County

Social Vulnerability Score

Weighted average score of **0.30** based on the CDC's Social Vulnerability Index.

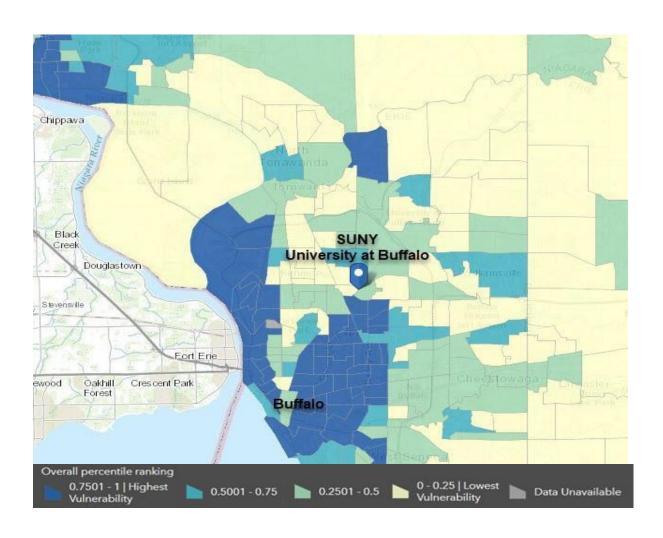
University of Buffalo- Vaccinations by Race



,	Harriman Hall, 3435 Main St., Buffalo, NY 14214
Vaccine site type	Type 3
Site Status (active, planned, or closed)	Active
Site Capacity (vaccinations per day)	1,000
Actual site throughput (doses provided over the past 30 days)	68 per day (avg.)

- Erie County is New York State's 8th most populous county with more than 900,000 people and contains the state' 2nd largest city Buffalo. At more than 250,000 people, Buffalo is larger than 47 of New York's 62 counties and makes up nearly 30% of Erie's population.
- There are 79 census tracks in Erie County, 68%, (or 54) of which have a Social Vulnerability Index (SVI) Rating over 0.5, according to CDC SVI Data. Of the 32 census tracts in the county that have an SVI rating over 80% of all of them are in Buffalo (see table below).

- The City of Buffalo also has some of the highest poverty rates in the state. Specifically, 25% of the city's population is living under the poverty level compared to 13% statewide, according to the US Census 2019 American
 - Community Survey. Of those living in poverty, nearly 4 out of every 10 (39%) have children in the household under 18.
- Buffalo's demographics are comparatively diverse too. Nearly 40% of Buffalo residents identify as Black or African American according to Census data, much higher than the statewide average of 17%. Only about half of the city's residents identify as white compared to 66% statewide.
- Due to Buffalo's high SVI rating, dense population, comparatively high poverty rates, and high percentage of individuals who identify as Black or African American, a mass vaccination site was established in Buffalo facilitate access to the vaccine for city residents.

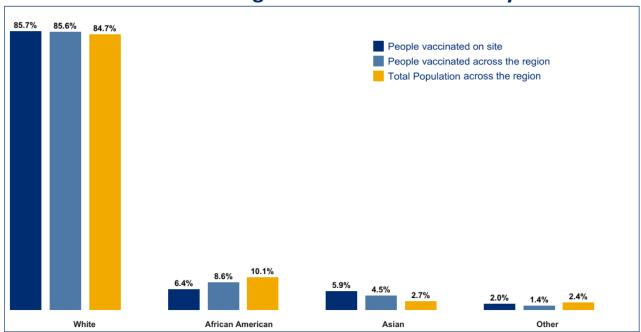


Conference Center of Niagara Falls, Niagara County

Social Vulnerability Score

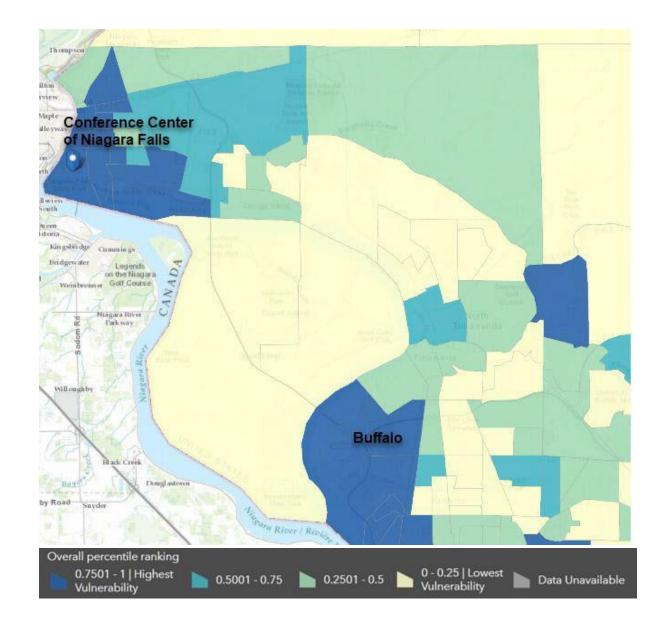
Weighted average score of **0.32** based on the CDC's Social Vulnerability Index.

Conference Center of Niagara Falls – Vaccinations by Race



Location (address or coordinates)	101 Old Falls St., Niagara Falls, NY 14303
Vaccine site type	Type 3
Site Status (active, planned, or closed)	Closed – Last Day of Operations: 7/19
Site Capacity (vaccinations per day)	4,000
Actual site throughput (doses provided over	N/A
the past 30 days)	

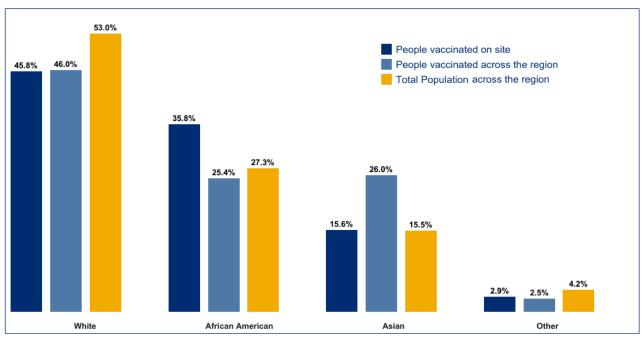
- Niagara Falls, a city of ~48,000 people, has a SVI rating of over 0.5 and poverty rate of 28.2%, well above the statewide average of 13%.
- In addition, the Niagara Falls site is able to provide additional vaccination capacity to residents in Buffalo, which is less than 20 miles away and one of the most densely populated, high SVI, diverse, and high poverty cities in New York State.



Medgar Evers College, Kings County

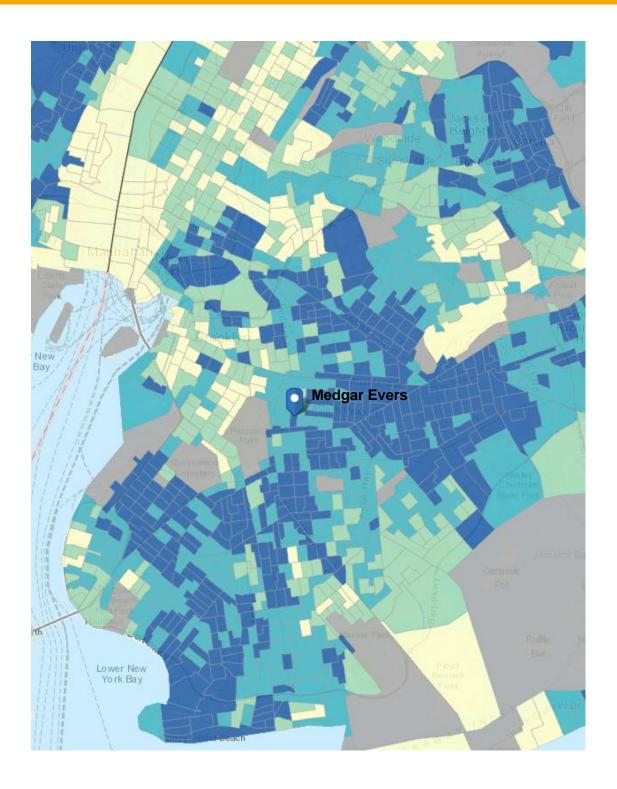
Social Vulnerability Score

Weighted average score of **0.63** based on the CDC's Social Vulnerability Index.



Location (address or coordinates)	231 Crown St. Brooklyn NY 11225
Vaccine site type	Type 3
Site Status (active, planned, or closed)	Active
Site Capacity (vaccinations per day)	1,000
Actual site throughput (doses provided over the past 30 days)	126 per day (avg.)

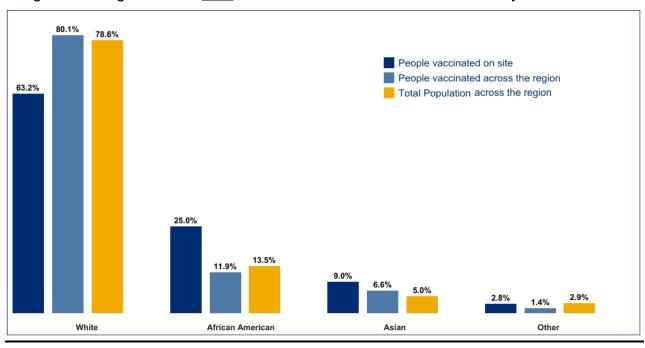
- Medgar Evers is located in Kings County (Brooklyn) which has one of the highest SVI rates in New York State, at .8153. The site was originally operated by FEMA as a COVID-19 Vaccination Center (CVC), but was subsequently taken over by the State after FEMA vacated in late May 2021. The State's decision to keep the site operational was based on its proximity to various high-SVI neighborhoods and it was in an area with a comparatively low vaccination rate and high poverty rate.
- Kings County is one of the most diverse counties in the State, with 34% of the population identifying as Black or African American, compared to approximately 18% statewide.
- Kings County's poverty rate is 18%, compared to 13% statewide.



Yonkers National Guard Armory, Westchester County

Social Vulnerability Score

Weighted average score of **0.57** based on the CDC's Social Vulnerability Index.

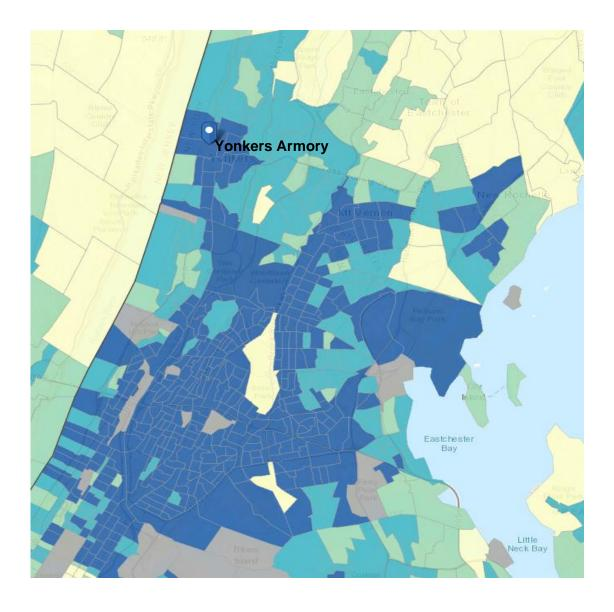


Location (address or coordinates)	Yonkers New York National Guard Armory
Vaccine site type	Type 3
Site Status (active, planned, or closed)	Active
Site Capacity (vaccinations per day)	1,000
Actual site throughput (doses provided over the past 30 days)	122 per day (avg.)

- The Yonkers mass vaccination site is located in Westchester County which
 has a high SVI rate of .5516. The site was originally operated by FEMA as a
 COVID-19 Vaccination Center (CVC), but was subsequently taken over by
 the State after FEMA vacated in late May 2021. The State's decision to keep
 the site operational was based on its proximity to various high-SVI
 neighborhoods.
- Westchester County, one of the most populous counties in New York with ~969k residents, is a critical juncture linking NYC to the rest of the State. It is also a key transportation hub in the tri-state region, bordering NJ and CT.
 This highlights the importance of establishing a vaccination site in the county

to controlthe spread of COVID.

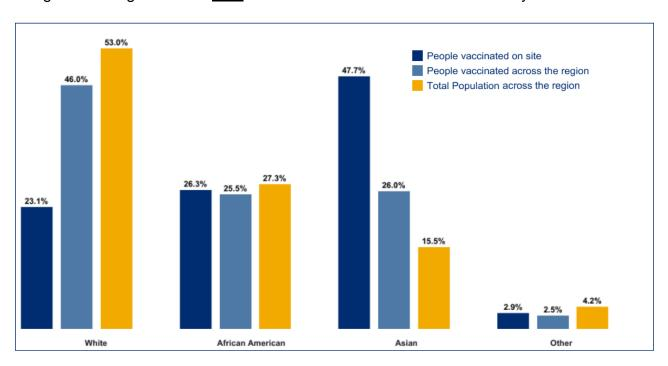
- Westchester is also particularly diverse, with 46% of all residents identifying as a minority.
- In particular, the Yonkers site is in a city with above average vulnerability and several neighborhoods with SVI ratings over .8, as shown in the map below.
- The Yonkers mass vaccination site is in or near the areas of high social vulnerability listed below:
 - o Yonkers 200k population, with 14.9% poverty rate
 - Mount Vernon 67k population, with 13.9% poverty rate
 - Sleepy Hollow 10k population, with 13.4% poverty rate
 - o Port Chester 29k population, with 11.0% poverty rate



York College, Queens County

Social Vulnerability Score

Weighted average score of **0.61** based on the CDC's Social Vulnerability Index.



Location (address or coordinates)	94-20 Guy R Brewer Blvd, Jamaica, NY 11451
Vaccine site type	Type 3
Site Status (active, planned, or closed)	Closed on 6/21/2021
Site Capacity (vaccinations per day)	1,000
Actual site throughput (doses provided over the last 30 days of operation)	87 per day (avg.)

- The York College mass vaccination site was in Queens County. It was operated by FEMA from March 2021 to May 2021, and subsequently operated by the State from late May 2021 until late June 2021. The State took over control of the site and continued operations because it was in a county with a high SVI rating of .6201. The State eventually closed the site because throughput dwindled in its last several weeks and there is another state-run site with higher throughput in Queens (Aqueduct).
- New York City is the largest city in the U.S., with over 8.4M residents. It is also one
 of the most diverse cities in New York State, with only 43% of residents identifying

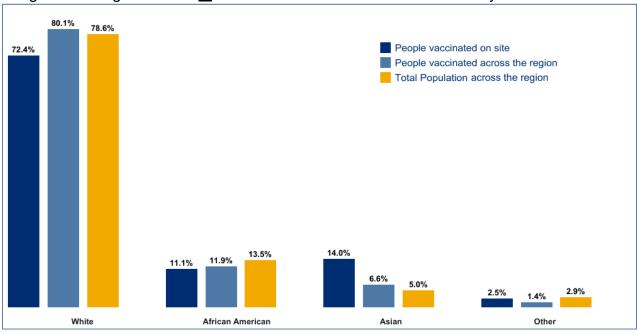
- as White compared to 70% White statewide. Despite pockets of high wealth and privilege, there remain large areas of poverty across the city, which has an overall poverty rate of 17.9%, higher than the statewide average of 13%.
- Queens is a populous, diverse county with high SVI rate of 0.62. ~75% of Queens residents identify as a minority and 13% of people live in poverty. Queens was also one of the counties that was hardest hit by COVID, with the 2nd highest total number of deaths from COVID (7,093 as of 9/20/21). This highlights the importance of having vaccination sites in this community.



SUNY Rockland (now Good Samaritan Hospital)

Social Vulnerability Score

Weighted average score of **0**. based on the CDC's Social Vulnerability Index.



	SUNY Rockland, 145 College Rd, Suffern, NY 10901 Good Samaritan, 255 Lafayette Ave, Suffern, NY 10901
Vaccine site type	Type 3
Site Status (active, planned, or closed)	Active
Site Capacity (vaccinations per day)	1,000
Actual site throughput (doses provided over the past 30 days)	41 per day (avg.)

- The SUNY Rockland/Good Samaritan Hospital mass vaccination site was established to serve the people of the greater Rockland county area, a county with a high SVI of .6038. The original SUNY Rockland site was located in an area with several neighborhoods over .8 on the SVI scale (see map below), and was active from April 2021 to mid-June 2021, at which point the site transitioned to nearby Good Samaritan Hospital because the throughput had waned and the hospital became a better location for the site.
- The SUNY Rockland/Good Samaritan sites are both located near the municipalities of Monsey and Spring Valley, which have high SVI rates (see

map below).

 Monsey's poverty rate is 40% and Spring Valley's is 26%, both well above the statewide average of 13%.

